




Mill Valley/Sausalito Multiuse Path Maintenance Project

PREVIOUSLY COMPLETED PATH PROJECTS



 2018 – E. Blithedale to Vasco Court



 2015 - Sycamore Roundabout




 2017 – E. Blithedale to Almonte Blvd.





PROJECT BACKGROUND


- Class 1 multi-use pathway.
- Most heavily used recreation facility.
- 2,500 users daily average with over 5,000 on busiest days.
- Important non-motorized commuter link.
- Safe Route to School servicing several nearby schools.





PROJECT SCOPE

The 1.4 mile south portion of path (Almonte to Gate 6) has not been repayed since 1981.






PROJECT SCOPE and STATUS

- Resurface path from Almonte
 Blvd. to Gate 6 Road
- Maintain existing alignment and width (10')
- Addresses short-term maintenance issues.
- Approximate 3-week construction period





PROJECT SCOPE: PAVEMENT ISSUES











PROJECT SCOPE: MICROSURFACING






PROJECT IMPLEMENTATION AND CLOSURE

- Pathway sections will be closed during implementation
- Dependent upon tides and weather.
- Closures short.
- Approximately 24 to 48 hours per section.
- Project start:October






PROJECT IMPLEMENTATION AND CLOSURE





PROJECT IMPLEMENTATION AND CLOSURE

 McGlashen will remain open during closures.





CLOSURE NOTIFICATIONS

How much advance notice?

As soon as we are able. Weather and tide dependent.

How will we communicate the exact closure dates?

Marin County Parks social media: Facebook, Instagram,

Twitter

- Next Door, Marin Connect
- Area partners, including:
 Safe Routes to Schools,
 Marin County Bicycle Coalition,
 CalTrans
- _o Direct communications with schools
- Updated pathway signage





CLOSURE NOTIFICATIONS







CLOSURE NOTIFICATIONS





MILL VALLEY - SAUSALITO MUP

Questions?







Thank you